Equipment

A good backpack is helpful and for routes in alpine terrain, a hat, gloves, a warm jacket and trousers are part of the basic equipment.

Waterproof shoes with non-slip soles, sunglasses, sun protection, and sufficient drinks are essential. A charged phone, torch, maps knife and a small first-aid kit should also be part of it.

For multi-day hikes we suggest a backpack with a capacity of

Water-Hikes

Talbachk	lamm 🦃 & U	pper Talbach '	Frail 🛛 C4
Schladming			Schladming
⊘ 1:20 h	<=⇒ 4.6 km	∱ ↓ 110 vm	easy
٠.	nt: Kraiter car park		

In Talbachklamm, you will hike along a wide, beautiful path through the gorge with the rushing waters of the Talbach as your constant companion. Don't overlook the viewing platform above the Talbach at the beginning of the gorge. An attractive option for the way back is the route via the Upper Talbach Trail. However, plan a walking time of 1:30 h, 4.9 km and 165 hm for it. This route is moderately difficult and not suitable for pushchairs.

Silberkarklamm 🖾 👼 Ramsau am Dachstein moderate Starting point: Silberkarklamm car park

A hike filled with variety leads you via steps and stairs along cascading waters and steep, towering cliffs, initially uphill through the gorge. Revealing itself at the end of the gorge is an imposing open cirgue, from where you will reach the Silberkarhütte in about 20 minutes. Return either through the gorge itself or, for experienced, surefooted hikers, along the Höhenweg (Wurzelsteig) back to your starting point.

Family-Hikes & Themed-Walks

Bachlalm 苟		₹ A
Ramsau, Filzmoos		Dachsteingebi
⊘ 2:20 h	∱ ↓ 370 vm	moderat
Starting point: Dachsteinrul	ne car park	
The Bachlalm is a popular excur		

stein. You can choose between forest trails or forestry lanes. Having arrived at your destination you will be greeted, not only by a pleasant refreshment stop, but also - in all likelihood - a colony of marmots that make their home here.

Rittisberg Summit-Cross 😭 🖾 👨 👼 🔻 🔻 Ramsau am Dachstein Starting point: Rittisbergbahn mountain station On the Gipfelrundwanderweg, you will walk southeast past the

Rittisstadl and follow signs for the "Gipfelkreuz" (summit cross). The summit cross as well as the lookout tower are located at 1,582m, treating you to breathtaking views of the Dachstein massif, Hochkönig and Grossglockner. Children discover an absolute paradise that includes a mountain playground, the "Grouse" theme path and a barefoot path.

Rittisberg Circular-Trail 🦃 🔛 Ramsau am Dachstein Starting point: Rittisberg south car park

along this wide pram-friendly path are the 400-year-old Halseralm as well as many other huts, some with petting zoos. You will also get great pleasure out of the Barefoot Path on the Rittisstadl or the mountain



Ramsau am Dachstein easy Starting point: Rittisbergbahn mountain station The Fairytale Path on the Rittisberg is a magical hike for the whole family. A newly created forest path leads to the Rittisstadl. Along the way, various fairytale stations promise great entertainment. Little

guests should pay close attention to each of the stations - since a

special surprise awaits at the Rittisstadl.

Roseggersteig 🔄 Ramsau am Dachstein moderate Starting point: Gasthof Edelbrunn From Gasthof Edelbrunn, the Roseggersteig takes you, occasionally via

steep forest paths, up to the Brandriedel. There, you are greeted by a

beautiful area of larch trees and an astonishing view of the Dachstein

massif. You will now hike briefly downhill via the Austriahütte to the Brandalm. At that point, a wide forestry lane leads back to the original starting point. Sattelberg Nature-Trail

Satterber	g Nature-Tra	II 99	V C3
Ramsau am	Dachstein		Sattelberg
💙 2:15 h	₹ 4.5 km	∱ 220 vm	easy
Starting poi	nt: Obere Leiten,	nature trail car par	k
The first Nati	ure & Ecology Path	n in Austria is a fasci	nating, instructive

attraction for big and small explorers. In around three hours, the path will take you through somewhat steep terrain with exposed roots to the summit of the Sattelberg, then downhill through occasionally hilly forests. A short section as far as the Sattelberghütte is also possible with a pushchair. At different stations along the way, you can learn interesting facts about nature in the area.



schladming-dachstein.at/gletscherwanderung

Lärchbodenalm Ramsau am Dachstein **Vordere Ramsau** () 1:30 h ← 4.0 km ↑ 310 vm easy Starting point: Hotel Feisterer car park A beautiful, relatively short hike to the Lärchbodenalm at 1,440 m altitude. Mostly, you will be on a forestry lane that climbs steadily, leading through a

beautiful mountain forest. After just one hour, you will come to a charming

forest clearing, the site of the Lärchbodenalm, an inviting opportunity for

№ C3

Reconstruction of the cable cars **Senderbahn Hauser Kaibling** and Mitterhausalm 1

Due to the construction of new cable car facilities during the summer season of 2025, there may be partial route diversions or closures, meaning that certain routes are not accessible or passable as usual. Please follow the signposting on site. You can find all information at

Panorama-Walks

Maralm Circular-Trail

Rittis Panorama-Trail 🖾 👨 苟

schladming-dachstein.at/en

	us			Hauser Kaiblin
	4:00 h 💝 7	7.3 km	∱√ 500 vm	■ moderate
Starting point: Tauernseilbahn mountain station	arting point: Tau	ernseilbahn ı	mountain stat	ion

footsteps of the herd of sheep from Hauser Kaibling, you hike along well-trodden, alpine paths and gain more and more altitude before reaching the summit of the Bärfallspitze at 2,150 metres.

easv Starting point: Dachsteinruhe car park The Maralm Circular Trail takes you on a hike along the border between Styria and Salzburg. A pleasant mountain road first brings you to the Schaidlalm where, with a little bit of patience, you might encounter some marmots. You now continue through alpine pastures and a larch forest to the Dachstein road, before hiking down through forests and pastures to the Dachsteinruhe.

Ramsau am	Dachstein		Rittisberg
⊘ 1:30 h	₹ 5.3 km	∱ ↓ 130 vm	easy
Starting poi	nt: Rittisbergbal	hn mountain statior	1
	, 0	amas, this hike takes re are essentially no	,
	, 0	the mountain statior estwards past the Ritti	

lookout tower and can marvel at the Dachstein south faces from several vantage points or enjoy the far-reaching views of the Ennstal Valley. Südwandhütte 🖾 👼 Ramsau am Dachstein Ramsauer Almgebiet

Starting point: Berghotel Türlwand The Südwandhütte stands in an impressive location directly below the mighty walls of the Dachstein massif. On a no-less-impressive tour, you can hike out to this popular hikers' refuge. From the valley station of the Dachstein gondola, a narrow gravel path leads uphill. After barely one hour, you will have reached your goal.

Snow-Hil the Seeth	ke to alerhütte 📵	H	№ B1
Ramsau am	Dachstein		Dachsteingebiet
◯ 1:30 h	4.0 km	∱ ↓ 190 vm	easy
Starting poi	nt: Dachstein mo	untain station	
	,		in glacier itself. From

the Hunerkogel mountain station, a well-maintained glacier path brings you to the Seethalerhütte and the Observation Point. This impressive refuge hut lies directly below the Dachstein summit, an inviting spot for Please note: Do not leave marked and prepared trails; danger of

5-Huts-I	like 🖺		№ B2
Ramsau am	Dachstein	Ran	nsauer Almgebiet
♡ 7:00 h	₹ 19.0 km	∱ 830 vm	moderate
Starting poi	nt: Gasthof Edelk	orunn	

This hike leads you to five of the most beautiful areas of alpine pastures on the Ramsau plateau. Beginning at Gasthof Edelbrunn, you will hike through meadows, fields and high forests. Tip: This hike can also be combined with the bus ("Dachstein Seilbahn"). Amid the alpine pastures, you will be greeted by multiple huts offering opportunities for rest and

Kuisteili	Summit		V D2
Haus			Weißenbach
⊙ 7:15 h	₹ 14.0 km	∱ ↓ 1,250 vm	■ difficult
Starting po	int: Gasthof Burg	staller, Rössing	
This long, the	ough quite magical	hike should only be a	attempted in good
weather. Sur	rounded by a beaut	tiful mixed forest, you	will set out from
Gasthof Burg	gstaller in the direc	ction of the Stornalm	n. You will make a
steep climb,	with the vegetation	on gradually dominate	ed by larch trees
especially in	the area of the Gs	eng Wand. Upon read	ching the summi
cross, you wi	II be greeted by a g	lorious 360° panoram	na.



Short Walks and Leisurely Tours

alleys Ci	rcular Trail		◊ A4
chladming			Gleiming, Pichl
2:00 h	₹ 6.5 km	∱ 160 vm	easy
tarting poi	nt: Hotel-Gastho	of Brunner, Gleimin	g
iring this he	eautiful walking to	ur vou will discover	several small idvllic

During this beautiful walking tour, you will discover several small idyllio villages along the sunny side of the Ennstal. Hugging the forest's edge, you will hike via Gleiming, Pichl, Grubdörfl, Warterdorf and Audorf. Each village captivating with its own unique appearance, character and charm.

Pichl Circular-Trail Starting point: Hotel-Gasthof Brunner, Gleiming This hike links the small villages that make up Pichl, mostly along pleasant forest and meadow paths. Beginning in Gleiming, the Pichl Circular-Trail first follows the river Enns as far as the western district of

Schladming "Obere Klaus". From there, it continues through the com-

munities of Pichl, Grubdörfl and Warterdorf before returning to Gleiming.

A marvelous walking tour on the sunny side of Ennstal. On beautiful

meadow paths with only a minimal climb, you will hike through the Pichl

section of Schladming and the so-called "Grubdörfl". There are so many

things to marvel at aside from the surrounding mountain panorama -

Aberg Circular-Trail

② 2:00 h **③** 5.8 km **♦ ↓** 205 vm

including the architecture of centuries-old farmhouses.

Starting point: Pichl bathing lake car park

Schladming

Alpine-Walk Ramsau am Dachstein ∱ **175 vm**

Starting point: Berghotel Türlwand An impressive tour at the foot of the imposing Dachstein: From Hotel Türlwand, you initially hike through alpine meadows and larch forests down to the Austriahütte. From there, ascend to the Brandriedel, a beautiful lookout point. Then, downhill again to the Brandalm, before using the wide "5-Huts-Hike" to return to the start.

Kulmberg	g Circular-Tr	ail 苟	№ B ₃
Ramsau am	Dachstein		Kulm, Ramsau Ort
⊙ 3:15 h	₹ 10.2 km	∱ 205 vm	easy
Starting poi	nt: Event centre R	amsau	

This is a family friendly hike. Awaiting you are gentle climbs, paths through forests and meadows, and a short dirt trail over exposed tree roots. With great lookout points along the way. We particularly recommend the view from the World Cup ski jump, from where you can gaze across all of Ramsau village and the farms scattered across the plateau.

	Philosopher's Path		№ B ₃ / C ₃
	Ramsau am Dachstein		Ramsau Ort
No. of the last of	○ 0:30 h → 1.6 km	↑ 40 vm	easy
	Starting point: Ramsau cent	re or Kulm	
	The Philosopher's Path itself	is a pleasant walk, ta	aking you in half an
	hour from Ramsau Kulm to th	e main town of Rams	au. The path on the
	forest's edge leads you along path is virtually flat, it is also s		

SummitLynx ...

Further information:

summitlynx.com

..is your digital summit- and hutbook -

available worldwide and always at hand!

Tauernblick Circular-Trail Schladming Schladming, Pichl Starting point: Trail-Head Planai Stadium

Taking you on both sides of the River Enns, the Tauernblickrunde leads

through forest and meadows, connecting Schladming with Pichl. North

of the Enns, you hike along the edge of the forest through a part of town known as the Obere Klaus. At the bathing lake in Pichl, you will cross the Enns, then continue via the mostly paved Enns Cycle Path. Enns Circular-Trail Schladming

easy Starting point: Trail-Head Planai Stadium This path brings you close to the river Enns. A mostly flat pathway takes you on a stroll from the Planai stadium in the direction of the congress centre Schladming, then to the right riverbank of the Enns. There, you can take a break and enjoy the sound of the rippling water before continuing your walk - always next to the Enns, of course.

Schladming			Rohrmoos
⊘ 2:15 h	₹ 6.3 km	∱ ↓ 265 vm	easy
Starting poin	t: Untertal Valle	ey	

you on forest and meadow paths, with a few shorter segments on paved footpaths. Many refreshment opportunities await you along the way. If you don't have that much time, you may opt for the "Weiderunde" as a **Katzenburg Circular-Trail V C4**

Schladming Starting point: Trail-Head Planai Stadium This tour takes you to the ruins of the Katzenburg castle, where, according to legends, a treasure is hidden. On steep forest paths and wide trails, you will experience beautiful views of Schladming, Rohrmoos and

Vorberg Path-of-Reflection Schladming Vorbera Starting point: Trail-Head Vorberg Steirerhof Especially on hot summer days, this path will help you find the perfect

way to cool down. From the hikers info portal at Vorberg-Steirerhof, you will walk into an extensive forest on the southern side of the Halserberg.

Spruce and pine trees provide welcome shade here, whilst the benches

the Scheichenspitz-massif. You finally return to the starting point via

forest- and meadow paths.

(1:40 h	₹ 5.2 km	∱ ↓ 130 vm	easy
Schladming			Vorberg
Vorberg (Circular-Trai	1	№ B ₃

Starting point: Trail-Head Vorberg Steirerhof On the Vorberg Circular-Trail you walk with a constant view of the Dachstein and Schladminger Tauern. Firstly, you will hike through the Wolfsschlucht in the direction of Ramsau-Vorberg. With the canyon behind you, you will cross glorious meadows, hike via forest trails and scattered houses, before the Hofweg brings you back to your starting

Panorama	-Trail West	₽ E	№ B3
Ramsau am D	Dachstein		Schildlehen
⊘ 3:30 h	₹ 10.1 km	∱ 145 vm	easy
•	nt: Event centre	Ramsau	

Almost flat, this scenic path leads through the western part of Ramsau. On a wide path, you will hike through meadows and fields, between maples and through forests. You will follow the stream and pass several farms. The easy tour is also navigable with a pram. For the Tannenweg, we recommend an all-terrain baby buggy.

Panoram	a-Trail East		№ B3
Ramsau am	Dachstein		Schildlehen
⊘ 2:30 h	₹ 7.8 km	∱ 150 v m	easy
٥.	nt: Event centre		
prams/strolle occasionally	rs as far as Pens narrow path winds	pen meadows and i sion Alpenhof/Feistel s its way through the Hofrat Gruber Weg, a l	rer. After that, the forest. If you cross

town of Ramsau.

Duregg Circular-Trail Ramsau am Dachstein moderate Starting point: Auwirt car park, Schildlehen The Duregg Circular-Trail serves as an exciting gateway to the alpine

pastures of Ramsau. From the toll gate on the Dachstein road, a secluded, though very beautiful hiking path takes you through forest up

to an elevation of around 1,700 meters. Awaiting you there are many

Further information at:

in the direction of Kulm, then continue via the Philosophenweg to the



alpine meadows and imposing views of the Dachstein.

Hofrat-Gruber-Path Ramsau am Dachstein **Vordere Ramsau** ○ 0:40 h → 2.2 km
 ↑ 50 vm easy Starting point: Catholic Church, Kulm

Oberhaus Circular-Trail Nr.1

Starting point: Schlossplatz, Haus centre

Gumpenberg Circular-Trail Nr.3

Starting point: Weißenbach centre

Birnberg Circular-Trail Nr.16

Starting point: Birnberg centre

○ 0:45 h
 ○ 2.4 km
 ○ 70 vm

This hike is ideal for families. Most of the time you are hiking at roughly 1,000

meters altitude, with all paths rated "moderate". From Haus im Ennstal, you

will hike through native flora to the top of the Gumpenberg. Make a side trip

Weißenbach-Burgstaller Circular-Trail Nr.15 🛛 🛚 E3

An easy hike begins in Weißenbach, though it does require a certain

degree of stamina. Climbing moderately, you will hike up to the sunny

Birnberg plateau, returning to Weißenbach via forest paths and forestry

lanes. One highlight of the tour is the "Burgstaller-Weißenbach"

This easy hiking loop allows you to experience the sunny Birnberg

plateau at its most beautiful. You will start at the village of Birnberg and

hike along flat paths, bringing you past beautiful farmhouses as well as

wonderfully maintained forests and meadows. With a bit of luck, you

might even catch sight of an animal or two grazing peacefully.

Bei der Hand

Vordere Ramsau

connecting path, treating you to views of the entire village below.

into Gumpental to enjoy a great view of the striking Höchstein.

Starting point: Schlossplatz, Haus centre

moderate

easy

Birnberg

easy

will be accompanied by the babbling waters of the Ramsaubach flowing next to you. With a little bit of luck, you might even see the Old Mill in action – it always operates on Fridays during the summer. Leiten Circular-Trail Ramsau am Dachstein

This walk leads you from Ramsau Kulm to the Old Mill. You will hike along

a narrow, gently falling path, occasionally over exposed tree roots. You

Starting point: Catholic Church, Kulm The Leiten Circular-Trail is a pleasant footpath leading through meadows and small patches of forest. This easy, attractive walk is family-friendly with only moderate changes in elevation and beautiful views of the

Sattelberg Circular-Trail Ramsau am Dachstein Sattelberg

∱√ 220 vm

Starting point: Catholic Church, Kulm This family-friendly hike leads you around the Sattelberg, promising interesting experiences along the way. As you follow this occasionally narrow path through the trees, you will also pass a loden factory and an old mill and cross the rushing waters of the Ramsaubach. In parts. The path becomes a hiking trail involving a moderately steep climb.

Kalvarienberg Circular-Trail Nr.9 Haus Ort ○ 0:50 h
 ○ 3.0 km
 ○ 120 vm easy Starting point: Schlossplatz, Haus centre As a leisurely walk for "in-between", we recommend walking up the

Calvary Path in Haus im Ennstal. Involving a moderate climb, you will start in the village center of Haus, passing numerous beautifully created altars as well as the delightful parish church of Haus im Ennstal, before

Ramsau am Dachsteir

Alpine-Tours

Torwanderung 🖾 🔭 Ramsau, Filzmoos For everyone who wishes to explore their chosen holiday spot on foot. Setting out from Haus village center, your hike takes you on nicely main-tained paths, moderately uphill, past the small village of Oberhaus and Starting point: Neustattalm car park through Lehen. Finally, you will climb to the top of the sunny Birnberg plateau, where this tour comes to its glorious conclusion.

> Südwandhütte, then via the Dachstein road back to the starting point. Jungfrauensteig 🖼 Ramsau am Dachstein Starting point: Gasthof Edelbrunn

> This hike takes you through craggy terrain to the Steinerne Jungfrauen, a Museum, a memorial to mountain climbers, and the Dachstein Chapel.



Dachsteingebiet Ramsau am Dachstein \bigcirc 4:30 h $\triangleleft = \bigcirc$ 10.8 km \bigcirc 1,015 vm \bigcirc moderate Starting point: Feisterer car park

you via a very steep pathway leading to the Lärchbodenalm. Becoming increasingly rocky, you continue to hike uphill through pine trees and across the green mountainsides of the Tiefkar. Finally, you will reach the scenic hut with a terrace inviting you to enjoy a well-deserved rest and

Legend

• • • • • • Ø via ferrata

no-dog zone

▼ starting point

Grafenbergalm

nature park area

wildlife sanctuary

Hiking Trail - easy

alpine ascent

nature conservation reserve

Bürgerwald

--- cableway - only winter operation

cableway - summer operation info office

Hiking Trail - moderate

•••••• Hiking Trail - difficult/

Dachsteingebiet difficult This tour brings you especially close to the Dachstein. First, you will hike through larch forest and across fields of scree, up to the "Tor", a natural gateway between the Raucheck and Torstein. A brief-yet-steep downhill stage brings you past the south face of the Dachstein to the

Dachsteingebiet

rock formation unique in Central Europe. Via a high-alpine path, you will continue to the Edelgriesskar, finally descending through mountain pine to the Austriahütte and Brandalm. There, you will discover the Alpine



The Guttenberghaus is the highest refuge hut in Styria. The hike up takes

Scheichenspitze Summit-Tour Ramsau am Dachstein **Dachsteingebiet**

Starting point: Feisterer car park The Scheichenspitze is an imposing summit on the Dachstein massif. For this high-alpine ascent via the Guttenberghaus, you will need to be surefooted, have a head for heights and possess considerable stamina. The higher you get, the rockier it becomes. Finally, a steep rocky pathway – or, if you prefer, a fixed-cable climb – brings you to the summit.

Königsetappe Ramsau am Dachstein **Dachsteingebiet** difficult Starting point: Feisterer car park

The aptly named "King's Stage Tour" spans 14.2 kilometers and demands roughly 25,000 steps as you make your way from the Silberkarklamm via the Guttenberghaus and Lärchbodenalm to Gasthof Fliegenpilz. On the high-alpine paths of the Dachstein, you will definitely experience the "heights" of enjoyment. Surefootedness and a head for heights are an absolute must!

Austrian Hiking Seal of Quality

P paid car park

hospital

🟋 village shop

train station

chairlift

service

gondola

public toilet

lake/ outdoor swimming pool

indoor swimming pool

hut with overnight stay &

Experience the "magic of walking" in the hiking villages of Schladming and Ramsau am Dachstein. Both villages are e.V (registered association) certified by the Association for Quality Assurance for Hikers in Europe.

Decisive factors are criteria such as the respective village as a starting point, the specialised hiking hosts, the quality and signposting of the trails and the beauty of the surrounding landscape.



camping

🥯 go-kart

archerv

golf course

horse riding

starlit places

grocery store

→ gastronomy

M museum

toll station


H bus station

sights/ attractions

no-driving zone



₩ C3



Helpful tips



sunset and current conditions. Adapt the tour to your condition with the right self-assessment. Mountain rescue emergency call: 140 Euro emergency call: 112

Inform your host where you are going or, if you are hiking for several days, put information about the planned route behind the windscreen of your car.

Tour planning: Make sure you are informed about the weather,

Proper handling of grazing livestock: The mountain pasture is not a petting zoo - avoid contact with the livestock and do not feed the animals. Keep calm, avoid the animals and cross the pasture quickly. Keep your dog on a leash and only let him loose if an attack is imminent. Close the gates at the fences after passing through.

Help preserve nature. Don't throw away anything, leave the plants and respect the wildlife and their habitat.

Take advantage of the hiking- and valley- bus offers for cross-valley tours, as an environmentally friendly and relaxed alternative to driving yourself. Numerous starting points can be easily reached by bus. Many bus and toll uses are included in the Sommercard.

You can find the current timetables here: schladming-dachstein.at/bus



Legend suitable for strollers → one way toll, parking fee or entry ← there & back roundtrip gondola (up- / downhill) film location difficulty level "Die Bergretter"

On this 14.5 km long theme path, you will experience water in all its facets - peaceful and glistening, foaming and thunderous, and in freefall down

the rocks of the Schladminger Tauern. Mostly easy to moderate hiking

paths next to alpine tarns, rushing streams and mighty waterfalls.

dogs not allowed

A1 starting point with

Water-Hikes

Starting point: Kraiter car park

Theme-Trail Wild Waters

grid square

walking time

starlit places construction site: metres of altitude.

Schmelzo	ofenrunde 🤸		№ D3
Schladming			Obert al
⊘ 1:15 h	₹ 3.6 km	↑ ↓ 55 vm	easy
Starting poi	nt: Wehrhofalm		

This easy, short walking loop is also suitable for strollers, leading from the display case, turned into a small museum offering interesting insights.

	-Path		№ B2	Hochwurz	zen Circular	-Trail	•
ıng	-Patn		₩ B2	Schladming			Hochwurz
ing			Mandling	→ 4:15 h	₹ 11.1 km	∱ ↓ 770 vm	moder
h	√− ▶ 10.1 km	∱ <mark>↓</mark> 245 vm	easy	Starting poin	t: Hochwurzen v	alley station	
poir	t: Hotel-Gasthof	Brunner, Gleiming		On and from	the Hochwurzen	n, you will find severa	al opportunities
hike	starts in Gleiming.	Firstly, you walk along t	he Mandlingbach	scenic hiking	tours, the mos	t beautiful being pa	ath No.60 throu

Starting po stream on flat meadow paths. You then head uphill through a beautiful mountain forest to the panoramic plateau with the Mandlberggut. From direct, but also steeper. For the walk back down to the valley, we suggest here, you descend to the Enns before walking alongside the river back to the stroller-friendly "4 Seasons Path".

dachstein.at/hauser-kaibling

Schladming, Untertal

Schladming	
	Untertal
	oderate

Starting point: Seeleiten car park The alpine trail "Durch die Höll" leads via paths flanked by teeming waters to the shores of the Riesachsee. Most of this tour involves stairways and boardwalks close to the Riesach Waterfall. The water plunges thunderously a total of 140 meters into the depths below. A 50-meter suspension footbridge is especially spectacular, taking you over the Riesachbach.

Neualm-Duisitzkarsee Circular-Trail 🔛 🔭

Starting point: Eschachalm On this tour, you will hike from the Neualm to the Duisitzkarsee - one of the most beautiful mountain lakes in the region. A classic hiking trail leads through high forest across a forest floor with exposed roots. Having arrived at the lake, the Fahrlechhütte and Duisitzkarhütte both invite you to stop by, relax and enjoy welcoming refreshments.

Bergsee Path - from Ursprungalm to Duisitzkarsee 🔛 💥

Starting point: Ursprungalm On this alpine tour, you will occasionally hike on historic pathways next to the water, past alpine pastures and huts, and discover several mountain lakes. A former trading route leads from the Ursprungalm to the Giglachseen, then to the Duisitzkarsee. You can enjoy the most beautiful

Silent Wa Hike to U	nters - Intersee 📵 🖣	\$	№ B2
Schladming			Reiteralm
⊙ 1:10 h	√ —⇒ 3.1 km	∱ 150 vm	easy
Starting poi	nt: Preunegg Jet r	nountain station	

This easy hike is ideal for families. You will start at the Reiteralmsee next to the Preunegg-Jet mountain station, then hike through a sparse coniferous forest to the Untersee. Even the path there is quite enchanting, with numerous smaller tarns and rest benches. Around the lake, too, there are lots of play opportunities for children.

From Reiteralm to Spi	iegelsee 📵	№ B2
Schladming		Reiteralm
	↑ ↓ 140 vm	easy

Starting point: Preunegg Jet mountain station This leisurely, short mountain hike leads to one of the most beautiful hiking destinations in the region: Mirror Lake on the Reiteralm. From the mountain station of the Preunegg Jet, you will hike along paths that are not very demanding, through forest and pastures to the famous mountain lake. If there is no wind, the mighty south face of the Dachstein is reflected on its surface.

Alpine Cir	cular-Trail t	o Moaralmsee	河流	№ E2
Haus			Hauser I	Caibling
⊘ 3:30 h	₹ 7.9 km	∱ ↓ 400 vm	■ mo	oderate
Starting poir	nt: Tauernseilhah	n mountain statio	1	

On this tour, you will hike to one of the most beautiful mountain lakes in the Schladminger Tauern. The gondola will carry you in comfort to the starting point of the hike. From there, you will hike via alpine paths, though climbing only moderately, to this idyllic jewel of a lake. Please leave your four-legged friend at home – dogs are not permitted at the Moaralmsee.

Gumpental – Moaralmsee 💥			V F2
Haus			Gumpental
⊙ 3:45 h	<=⇒ 8.4 km	↑ ↓ 540 vm	moderate
Starting poir	nt: Stangl Alm car	nark	

Starting point: Stangl Alm car park The romantic Gumpental is extraordinarily attractive due to its pristine alpine pastures. For hikers, this valley with the beautiful Moaralmsee is a rewarding destination. This turquoise lake is reached via easy paths. Situated at the foot of the steep cliffs of the Höchstein, it is also ideal for a pleasant rest.

Family-Hikes & Themed Walks

Fairy-Tale	-Path	₹ C2
		Rohrmoos
₹ 4.3 km	↑ 150 vm	easy
t: Junction Schv	vaigerhof car park	
	₹ 4.3 km	Fairy-Tale-Path

hiking loop is great fun for the whole family. At numerous fairytale stations along the clearly signposted path through meadows and forests, young visitors also discover a wide selection of play equipment. The upand downhill sections are very gentle and can even be negotiated comfortably with a stroller.

Mushroom-Path		₹ C:	
Schladming		Rohrmoos	
⊘ 1:00 h	∱ 110 vm	easy	

Starting point: Hochwurzen valley station You will discover chanterelles and lots of other native mushrooms along this route via forest paths and forestry lanes to the Hochwurzen. Several info boards along the way share interesting facts about chanterelles. Also stroller-friendly from start to finish, promising an enjoyable experience for

the whole family.

Schladming			Hochwurze
√ 1:45 h	₹ 3.8 km	∱ 280 vm	easy

The Rossfeld nature path is an instructive walk for young and old, with numerous boards telling all about the region's flora and fauna. On a wide, easy pathway, you will hike a little downhill from the mountain station of the Hochwurzen summit lift, then uphill again to the Rossfeld, Bench-Path: If you want to stay at the foot of the Roßfeld, visit the Bench-Path with its 20 original benches. Allow 1:00 h for the 2.3 km circular route with 120

Schmelze	ofenrunde 🨸		№ D3
Schladming	ı		Obertal
⊘ 1:15 h	₹ 3.6 km	∱	easy
Starting poi	nt: Wehrhofalm		

Scwemmberg

Wehrhofalm out to the historic nickel-smelting furnace in Obertal just outside Schladming. Here and with great commitment, the only ruin of a nickel smelter in all of Europe was restored and, through addition of a walkable

Panorama-Hikes

	Hochwar	Ech Chiculai	IIdii	V 62
2 –	Schladming			Hochwurzen
g	⊘ 4:15 h	₹ 11.1 km	↑ ↓ 770 vm	moderate
	Starting poir	nt: Hochwurzen v	alley station	
	On and from	the Hochwurzen	, you will find severa	l opportunities for
h	scenic hiking	tours, the most	beautiful being pat	th No.60 through
ul	forests and n	neadows. The pat	h over the Hüttecksa	ttel is a little more

Hochwurzen − Roßfeld − Guschen 😇 🔻 C2			
Schladming		Schlad	lminger Tauern
⊘ 4:00 h	₹ 9.1 km	∱ <mark>↓ 390 / 1,090</mark> vm	moderate

Starting point: Hochwurzen mountain station On this moderate tour, you will hike to the beautiful summit of the Guschen. Arolla and mountain pine flank the path, while the gentle undulations of the Rossfeld make this tour very relaxed. From the Hochwurzen and Guschen, you will enjoy panoramic views of the

Untertal Panorama-Path		₩ C2	
Schladming			Unterta
⊘ 3:00 h	10.0 km	↑ 260 vm	easy
Starting poin	t: Untertal valle	ey	
A scenic tour	that lives up to	its promise. On easy p	aths, you will hike

Dachstein massif and Schladminger Tauern.

alongside the Untertalbach and occasionally higher up the mountainside through the front portion of the Untertal. Along the way, you will get to enjoy beautiful valley views and the magnificent sight of the Dachstein

"In the miner's Footsteps" – from Untertal Valley to Obertal Valley		₹ C2
Schladming		Untertal, Obertal
	↑ 330 vm	easy
Starting point: Untertal Valley		

From Untertal, you will hike past many traditional farmhouses into Obertal. Constantly next to the Obertalbach, an ideal opportunity to cool off from time to time. In front of you, the Schladminger Tauern, where miners once quarried silver and nickel from deep inside the mountains. As an alternative, you can also set out from the town center of Rohrmoos.

Schladming			Plan
⊙ 3:00 h	→ 5.8 km	↑ 1,080 vm	■ modera
Starting poir	nt: Trail-Head Plai	nai stadium	
The easternm	nost route from S	chladming up the Pl	anai begins at tl
hiking info por	rtal next to the Pla	nai stadium, initially th	rough stretches
forest and mo	ountain meadows.	As of the Wieslechalm	n, you are mainly

From Wieslechalm to Planai

a mountain forest until you reach the Planai mountain station. If you add another 10 minutes to your hike, you will be able to enjoy the magnificent panorama from Planai summit. **Erzweg Circular-Trail**

Schladming			Planai
⊘ 2:30 h	₹ 7.2 km	∱ ↓ 350 vm	moderate
Starting poir	nt: Hotel Poserho	f, Fastenberg	

mined on the Krahbergzinken beginning in the 17th century. Back in those days, the miners labored arduously transporting the ore back along this path to Schladming. Today, however, you can simply enjoy the glorious views of the Ramsau plateau and Dachstein massif.

rail 🌡 🗇	№ D2
	Planai
↑ ↓ 30 vm	easy

Startpunkt: Bergstation Planai Seilbahn This hiking loop is almost flat, taking you once around the summit of the Planai. The name says it all, since this hike treats you to amazing views of the Ennstal, the Dachstein and the surrounding mountain world. But the path also teaches you a lot: several info boards tell you about the flora and fauna, and other interesting tidbits from the region.

Gollinghütte and Gollingwinkel at Steinriesental **Schladming Schladminger Tauern**

moderate Starting point: Seeleiten car park The Gollinghütte and Gollingwinkel are two relatively easy-to-reach hiking destinations at the foot of the imposing Golling north face. A moderate climb will lead you through aptly named Steinriesental, the

"valley of rock giants". The Gollingwinkel is an impressive natural

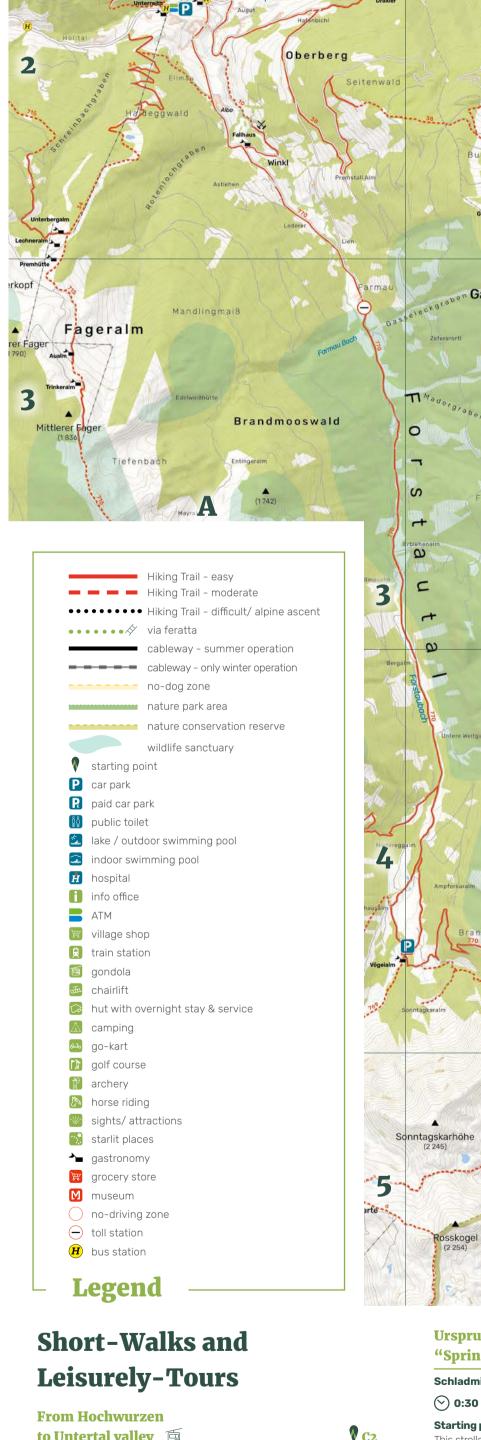
amphitheater, nicknamed the "place of the gods".

Reiteraln	n Summit-Lo	oop 🖻	№ B2
Schladming			Reiteralm
⊙ 3:00 h	₹ 5.4 km	↑ 450 vm	moderate

Starting point: Preunegg Jet mountain station This path takes you to the top of several peaks. From the mountain station of the Preunegg Jet, a moderate climb will bring you to the Gasselhöhe. You now continue through pine trees and alpine meadows in the direction of the Rippetegg. From there, you make a steep descent to famous Mirror Lake before a wide forestry lane leads you back to your original starting point.

From Reiteralm to Pichl 👨		№ B2	
Schladming		Reiteralm	
⊘ 2:30 h → 7.3	km	■ moderate	
• • •	gg Jet mountain station		

This hike starts next to the Reiteralmsee, leading via a hiking trail and, in some cases, forestry lanes down into Preuneggtal. There are also some segments alongside the Reiteralm and Preunegg roads. The views of the Ramsau plateau and Ennstal valley are simply splendid.



From Hochwurzen to Untertal valley 🖆			№ C2
Schladming		Ro	ohrmoos, Untertal
⊘ 1:50 h	→ 5.3 km		moderate
•	nt: Hochwurzen n	nountain station	

This hike is exclusively downhill. From the summit of the Hochwurzen, you will hike down into Untertal, mostly on alpine trails becoming quite steep at times. These are regularly interspersed by forestry lanes and meadow paths, giving you a chance to catch your breath.

via Johanna Höhe			₹ C2	
Schladming			Rohrmoos, Obertal	
⊘ 1:20 h	₹ 4.3 km	∱ √ 150 vm	easy	
Starting poi	nt: Trail-Head Roh	rmoos centre		
This tour is a	shorter alternative	to the full "Knappe	enrunde". Half-way to	
116		01	dead to a constitue of the second of the sec	

Short Miners' loop

Hopfriesen, you will branch off into Obertal, an extended loop and beautiful forest path bringing you back to Rohrmoos. Along the way, you will mostly find yourself on farm paths, narrow roads, meadow trails and forestry lanes.

Ursprungalm Circular-Trail "Spring of Senses" 😓 🕮 ⊙ 0:30 h ← 1.5 km ↑ 30 vm

sphärenpark

Starting point: Ursprungalm This stroller-friendly hiking loop on the Ursprungalm is both scenic and instructive. Numerous info boards provide intriguing insights into the history of mining at the Ursprungalm and Giglachseen. You will also find information and exhibitions about a Heidi-movie that was shot here in 1988.

Schladining		Pialiai
⊙ 2:30 h → 7.3 km	√ 1,080 vm	easy
Starting point: Planai mountain s	tation	
Here, you will hike in the same place	e where world char	mpions come to ski
in winter. From the Planai mountain	station, you will fo	llow the race slope
all the way down to Schladming. A b you past the starting points of the m key passages of World Championsh	nen's downhill and	0 1

Planai World Cup Trail 📵

Wild Waters wherever you're going Get your brochure "Naturerlebnis Wasser" free of charge from our information offices.

Alpine-Tours

aubschachenweg 😐	◊ BA	
chladming	Schladminger Tauern	
· 4:00 h → 10.8 km	$_{\forall}^{\downarrow}$ 260 / 740 vm	moderate
tarting point: Ursprungalm		

Mitterberg

You will need good hiking shoes for this alpine trail. From the Ursprungalm, you will hike along the mountainsides of Preuneggtal towards the mouth of the valley. A special highlight greets you between Neudeggalm and Oberer Moarhofalm: An ancient rockslide created a virgin forest that is home to spruce, larch and pine trees.

-	ath Ursprung en - Hochwu		№ B4
Schladming		Schladmi	inger Tauern
⊙ 7:00 h	→ 13.5 km	[^]	difficult
Starting poir	nt: Ursprungalm		
The Alpine-Tr	ail from the Urspr	ungalm to the Hochwurz	en has many

highlights in store. You will hike past the Giglachseen and Brettersee lakes, and up to several summits. You will mostly be on alpine hiking paths, interspersed with high pastures and rocky terrain, while other stretches lead through magical forests of larch and pine.

Around the Styrian Kalkspitze Starting point: Ursprungalm

In the midst of the ancient rock of the Schladminger Tauern, the lime-stone peaks of the Steirische- and Lungauer- Kalkspitze really stand out. This alpine tour treats you to marvelous views of them both. That said, the two Giglachseen, the Oberhüttensee and several refreshment points along the way make this tour especially attractive. Experienced mountaineers may also wish to conquer the summits of the Steirische- and Lungauer- Kalkspitze as well!

Rotmandlspitze: From Ursprungalm			
to Eschachalm 🕮 🔭		№ B4	
Schladming	Schladminger Tauern		
⊘ 6:30 h → 13.7 km	[↑] 860 / 1,260 vm	difficult	
Starting point: Ursprungalm			

All kinds of experiences await you on the way from the Ursprungalm to the Eschachalm. You will hike along a historic Roman way, past the high-alpine Giglachseen and Knappenseen lakes, and cross the striking RotmandIspitze. Heading back to the valley, you will hike from the Keinprechthütte through the beautiful alpine pastures of the Neualmkar.

Preintalerhütte and Sonntagskarseen 🕮 💎 🛛 🛂

phärenpark

Bürgerwald

Starting point: Seeleiten car park This hike is literally overflowing with "wild waters". Just five minutes after the start, you will be greeted by rushing mountain streams. Several viewing platforms and a spectacular 50 m long footbridge treat you to imposing views, before finally reaching the broad alpine pastures surrounding the deep-green Riesachsee. From the Preintalerhütte, you will be able to

rom Unt	ertal to Hoch	wildstelle		№ E3
chladming			Schlad	lminger Tauern
) 10:00 h	₹ 19.0 km	∱ ↓ 1,770 v	m	difficult
arting poin	t: Seeleiten car p	ark		

hike uphill via moderate paths leading to the Sonntagskarseen.

From Untertal, a high-alpine mountain tour leads to the Hochwildstelle. A not-too-difficult start uphill via a forestry lane or via the "Höll" alpine trail, is followed by an alpine hiking path. Finally, you will climb and scramble, making use of various safety features, until reaching the summit. Surefootedness, a head for heights and endurance are all essential!

Keinprechthütte 🖾 🔭 Schladminger Tauern **○** 4:00 h **○** 10.7 km **○** 670 vm moderate Starting point: Eschachalm

On this tour, you will hike in the footsteps of Schladming miners. Pleasant hiking paths lead to the Obertal valley head, site of the Keinprechthütte in the midst of a historic mining area. The hut isn't only a good place to take a break, it is also an outstanding starting point for other mountain tours.

Naturpark

Sölktäler

Weitkar -

Obertaler .	Alpine Circ	ular-Trail 🖾 🔭	₹ D 4
Schladming			Obertal
⊙ 6:00 h	→ 13.0 km	[^] ↑ 1,022 / 855 vm	■ moderate

Starting point: Hopfriesen This variety-packed hike leads to beautiful alpine pasturelands and several mountain tarns. From the Hopfriesen, you will hike along a historic miners' path to the Giglachseen in the fiord-like Giglachkar. There, on an alpine trail, you will cross the Murspitzsattel and come to the Duisitzkarsee. As you drop back down to the valley, you will come to the Eschachalm.

More tours at:

schladming-dachstein.at/wandern

Klafferkessel

It still goes on...

Our Schladming-Dachstein adventure region doesn't end with this map. In the other two copies you will find many more wonderful hiking tours and natural tips for your summer holiday, all waiting to be discovered by you!



Even more adventures

Action while biking or trail running, fun while climbing, adventures in the gorge or simply information about holidays with children, cable cars and rules of conduct on the mountain pasture - you can find all this and much more in our "Summer Experiences" brochure.

Our alpine pastures, huts, restaurants and many other locations provide the necessary refreshment after lots of nature and activity.

Get an overview and pick up the brochures free of charge from our information offices



Nature and you


The wildlife in our mountains need certain resting areas - on the one hand to raise their young and on the other to save energy.

So please stay on the marked paths! Please also help us, to keep our environment clean. If you take a drinking bottle or a snack bag with you on the trail, please don't leave it behind in the forest. These various materials take between decades and millennia to decompose completely and are a danger to animals and groundwater.

Mutual Consideration

Due to agricultural and forestry work, there may be closures, diversions or impairments to paths even during the peak season. You can find all this information in the tour description online at schladming-dachstein.at/hiking.

Also be aware that most of the hiking trails are on private property and often on agricultural and forestry land. Therefore, please be considerate of the necessary management and always act on your own responsibility.



The Sommercard

is there for you

services at: sommercard.info

The included public transport ensures that you can get around comfortably and sustainably during your holiday. The cable cars take you up high and the toll roads take you to unique places.

You can find an overview of all Schladming-Dachstein Sommercard

Here you can find your suitable bus connection including toll: schladming-dachstein.at/sc-busse

hese cable cars are also opened for you during summer: schladming-dachstein.at/sc-bergbahnen





Disclaimer: All information has been compiled with the utmost care and the latest findings. The information is provided without guarantee and does not claim to be complete. The use of the tours is exclusively at your own risk and at your own peril - therefore on your own responsibility. We therefore accept no liability for any accidents or damage of any kind. Everyone is responsible for their own route selection and assessment of their own

experience, ability and alpine dangers!

Publisher: Tourismusverband Schladming-Dachstein General Manager: Mag. (FH) Mathias Schattleitner, Ramsauerstraße 756, 8970 Schladming Concept, design: G.A. Service GmbH, ga-service.at Photos: Christine Höflehner Veronika Grünschachner-Berger Christoph Huber Hans-Peter Steiner, Gerhard Pilz

Cartography: © Printmaps.net/OSM | Preparation: Gerhard Pilz Printing: Druckhaus Rettenbacher | Status: April 2025

Subject to research, typesetting and printing errors and changes. For reasons of better readability, we refrain from using the language forms male, female and diverse at the same time. References to persons apply equally to all genders.